

# GLOBE International Virtual Science Symposium 2019

## WATER QUALITY IN NEARBY AREAS TO CANELONES CITY THROUGH THE USE OF MACROINVERTEBRATES AS BIOINDICATORS.

### **Participating students:**

Nicolás Verde (5th grade) Mariano Aguiar (6th grade) Belén Viera (8<sup>th</sup> grade)

### **Teacher Coach:**

Dario Greni Olivieri

### Rural School No. 88, "Alfred Nobel" Las Violetas, Canelones

### Scientific Advisor:

María José Manivesa (Chemical Engineer)

https://www.linkedin.com/in/mar%C3 % ADa-manivesa-29749631 /

Montevideo, April 5, 2019

### **Table of Content**

1. Abstract
2. Research question, hypothesis and objectives
3. Introduction
4. Research methodology and materials
4.1 Study area
5. Results
5.1 Data analysis
5.2 Description of the sampling areas
5.3 Physicochemical quality of water10
5.4 Analysis of results
6. Discussion
7. Conclusions
Bibliography18
Acknowledgments1
Anexes
Schedule of activities
Data entry screenshots to the GLOBE database
Badges to which the group nominates
Photographs24

### TITLE

## WATER QUALITY IN NEARBY AREAS TO CANELONES CITY THROUGH THE USE OF MACROINVERTEBRATES AS BIOINDICATORS.

### **1.ABSTRACT**

The situation of Canelón Chico creek was evaluated in three different study sites: before (Cascadita de los Monjes), next (Artigas Park) and after Canelones city (Pacífico creek), with the aim of verifying whether the activities of the inhabitants of this city affect the quality of freshwater of the mentioned stream in the same way.

The research question says: Due to human activities of the inhabitants of the city of Canelones, is the freshwater quality of the stream studied affected differently along a spatial gradient according their proximity to the population?

Therefore, these objectives were established: Analyze the state of water quality in Canelón Chico creek in three different sites, through the study of macroinvertebrates as bioindicators during the winter season in June.

Inform the population and the authorities concerned so that they intervene on the results achieved while maintaining or improving water quality.

This unique monthly assessment was done using MACROINVERTEBRATES as these beings are BIOINDICATORS of water quality according to its biotic index that is obtained from the sum of the scores assigned to the families that have been identified in the samples. The findings were supplemented with water physicochemical measurements (pH, transparency and temperature) using GLOBE protocols.

In the three different sampling points, 3 repetitions were made. At the end of the monitoring and after the establishment of correlations between the evaluated variables, it is concluded that in the PACIFICO CREEK water quality is VERY CRITICAL since it has a lower number of biotic index with respect to the other two sites. The results of this research will serve to raise awareness among residents of the area of influence of the creek, communicating the research results through different means.

Keywords: Macroinvertebrates, water quality, sensitivity of bioindicators, Canelón Chico creek

### 2. RESEARCH QUESTION, HYPOTHESIS AND OBJECTIVES

#### **Researchable question**

Due to human activities of the inhabitants of the city of Canelones, is the freshwater quality of the stream studied affected differently along a spatial gradient according their proximity to the population?

### Hypothesis

Hypothesis raised. In places with less human activity, far from Canelones City, the amount of macroinvertebrates is greater than in the area next to the city.

Null hypothesis: Are there no differences in the intensity of human activities on the population of macroinvertebrates along the Pacífico Creek?

### **Objectives**

 $\checkmark$  Analyze the state of water quality in Canelón Chico creek in three different sites, through the study of macroinvertebrates as bioindicators during the winter season in June.

 $\checkmark$  Inform the population and the authorities concerned so that they intervene on the results achieved while maintaining or improving water quality.

### **3. INTRODUCTION**

"Santa Lucía River Basin has a strategic importance for Uruguayan society as is the main source of water supply, providing drinking water to 60% of the population across the country. In the sub basin Santa Lucía Chico, Paso Severino reservoir is located, with a dam of 20 km<sup>2</sup> with 70 million m<sup>3</sup> of volume, and 3.5 m deep, which receives a water drainage area of 2500 km<sup>2</sup> (Florida Department). The reservoir allows flow control of the water downstream, to supply the OSE (State Sanitary Works) water treatment plant, located in Aguas Corrientes (Canelones). The main purpose of purified water is domestic use.

Having an appropriate management system in the basin is essential to have enough water in quantity and quality to cover all necessary uses and avoid environmental conflicts. Therefore, they must converge on systems of use and commitment by users in all subbasins, from north to south, in order to avoid deterioration or contamination of water. The basin area extends along six departments; therefore, environmental policies should be agreed to coordinate actions to advance on the path of sustainability. "(Achkar, 2012, p. 1)

According to the Measure 8 applied by DINAMA (National Environmental Directorate), Ministerial Resolution No. 229 / 015 states that those owners bordering such important river basin must comply with an action plan for its protection.

"Because of the input of organic matter, riparian vegetation plays an important role in the structure and complexity of rivers (Boothroyd et al., 2004). The riparian vegetation is more

connected to life happening in the river than outside it, playing a main role in the trophic chain of these environments and in determining the composition of the communities that inhabit them such as macroinvertebrates are (Vannote et al, 1980; Corbacho et al, 2003). Changes in land use are reflected in water resources, suffering degradation in quality through contamination. At the same time, there are lots of aquatic and terrestrial ecosystems that depend directly on the quality of water" (Morelli, 2014, p. 1160).

In these waterways there are large quantities of species living together, such as tadpoles, larvae, small and medium-sized fish like catfish, mojarrita (*Pyrrhulina australe*) and tararira (*Hoplias malabaricus*), diversity of snails, mosquitoes, flies and birds like the aguatero (*Nycticryphes semicollaris*), the pavita de monte (*Penelope obscura*) and horneros (*Furnarius rufus*)

"The presence, condition and quantity of certain group of organisms such as fish, insects, algae, plants or other aquatic life can provide accurate information about the health of a water body (rivers, streams, lakes, wetlands, estuaries). That is, the biological characteristics are used to understand the factors in their environment" (Pugaca, 2012).

"Focusing on the beings that allow this research, it can be established that the benthic macroinvertebrates are organisms that live at the bottom of rivers or river beds, which can be seen with naked eye. Their great diversity, type of food and different life cycles make them good indicators of the ecological quality of rivers, offering a wide spectrum of responses to different environmental disturbances.

These individuals are used as biological indicators for the following characteristics:

- ✓ They are widely distributed, abundant and easily collected because of their size that makes them visible to naked eye.
- ✓ Being in all aquatic systems, encourage comparative studies. The taxonomy of various groups is known, and its identification is relatively less complex compared to inferior groups such as algae, bacteria or fungi.
- ✓ The sedentary nature of many of the species, facilitates spatial assessment of long term adverse effects in the community.
- $\checkmark$  The sampling technique is relatively simple and with inexpensive equipment.
- $\checkmark$  After a disturbance, they require minimum time to recover.

The most sensitive groups to ecosystem alterations are aquatic insect larvae of Trichoptera, Ephemeroptera, Plecoptera and the larvae and adults orders of Coleoptera. These individuals are highly sensitive to degradation of aquatic ecosystems.

On the other hand, Hyalellidae and Amphipoda species are resistant to changes in the ecosystem in which they live.

Macroinvertebrates help to know the water quality of the Canelón Chico creek. They are a tool to reflect and establish what could be the state of the stream. "(MMAYA, 2012, p. 17)

In order to verify the effect of human activities on the river, and to raise a long term participatory monitoring proposal in the area, it was proposed to develop this research that seeks identify the most sensitive species to certain water conditions.

In June the samples were taken in the study areas. During that period it could do all that was proposed: the macroinvertebrates, water temperature, pH and water transparency GLOBE protocols.

### 4. RESEARCH METHODOLOGY AND MATERIALS

#### 4.1 Study area

Canelones is an Uruguayan city, capital and administrative center of the department of Canelones and its municipality homonym. It has a population of 19,865 inhabitants. It is one of the most important cities of the department, in the southern part of Uruguay, which is located along the Canelón Chico creek. According to the above mentioned, this creek is more than important for the inhabitants of this urban center since it provides them the water used daily for different activities.

The surrounding inhabitants have pastures and livestock breeding, small orchards and in recent years has flourished the number of soybean fields.

It is located at -34.516666  $^{\circ}$  and -56.283333  $^{\circ}$  geographic coordinates, with a maximum height of 29 m. above sea level.

The three sampling sites are all within the Canelón Chico water stream, an important stream for the inhabitants of the south of the country as it is tributary of the main river which water is extracted to be made drinkable and consumed by the inhabitants. Therefore, it was decided to estimate the quality of that water and observe the characteristics of the three sites from north to south. They are in a radius of about 4 km. from Canelones city. One of them, (Cascadita de los Monjes), is located in Villa Guadalupe, before the city. The second (Pacífico creek), is in the area of Margat and the third (Artigas Park) is on the eastern edge of the departmental capital, just 500 meters from it.

The first thing to do in each one of the chosen sites was to define the area and select a 50 meter transect line with the guidelines of GLOBE protocols to perform the corresponding studies y samplings there.

A characterization of the study areas was made based on the following criteria which may influence the quality of the water.



\* Location of the 3 sites according to proximity to the city of Canelones

### Table 1

Elements used for habitat characterization of the sampling areas were plotted to facilitate sites comparison.

UNIT OF MEASUREMENT
Presence / absence
Туре
In meters

The criterion used to prepare this table was direct observation, recording presence or absence of said elements.

For the only monitoring of water quality undertaken in 2017, the GLOBE protocols used were:

- 1- pH
- 2- Temperature
- 3- Transparency
- 1- pH indicates the acidic content of water. The pH scale (measured from 0.0 to 14.0) is a logarithmic scale of concentration of (H+) ion hydrogen. Solutions with a pH higher than 7.0 are classified as basic and those with pH less than 7.0 are acidic. pH 7.0 is neutral. Per each pH unit, concentration of hydrogen ions is ten times larger than the next. Therefore a small change in pH might have significant effects on water quality. Most lakes and streams have pH values between 6.5 and 8.5. (GLOBE, 2005, p. 2)

pH measurements were taken with a digital pH meter brand Cole Parmer, which was calibrated before performing field work, with the calibration solutions for pH 4 and 7. Such measurement was repeated three times in each of the sampling sites.

2- Temperature is a simple measure to do. However, it is very important because allows scientists better understand other hydrology measurements such as pH, which is the case that concerns us. The temperature influences the amount and diversity of aquatic life. (GLOBE, 2005, p. 2)

This measurement was performed with alcohol thermometer calibrated days before the field work. This measurement was repeated 3 times in each of the sampling sites.

3- The third measurement performed was water transparency. Suspended particles in water are similar to dust in the atmosphere, since they reduce the depth to which light can penetrate. Sunlight provides the energy for photosynthesis. The depth to which sunlight penetrates in the water body determines the depth to which aquatic plants can grow.

Transparency decreases with the presence of molecules and particles that can absorb or scatter light. Black or dark materials absorb more wavelength light while white or clear materials reflect it. The particle size is also important.

The way the light disperses as enters a water body depends on the amount, composition and size of the dissolved and suspended materials. (GLOBE, 2005, p. 2)

This measurement was performed using a transparency tube of 120 cm, creating shadow there in, and repeated three times in each of the sample sites. The water was extracted from the stream using a jar that is reserved for that purpose.

These protocols were performed in conjunction with the macroinvertebrates protocol as they enrich the discussion about the possible causes of the existence of these beings in the current study. The data is then recorded on the data entry sheet provided by GLOBE to be uploaded to the web.

Beyond performing protocols to know the pH, temperature and water transparency, the investigation focused on the collection, sorting and counting macroinvertebrates of that were obtained in the three samplings. The sampling technique used was the one for muddy bottoms. (GLOBE, p. 15) This work was carried out at solar noon local time.

Three replicates were performed at each site by placing individuals found in jars with water from the stream of study. These jars were labeled and taken to classroom where the specimens were observed with magnifying glass, were classified and counted.

The Identification Key: "Miniguía zooplankton y macroinvertebrados de agua dulce de Uruguay" (s.d.) was used for species identification. Biologist Emanuel Machin, who accompanied all the research, provided this key and guided in using it for identification.

We chose macroinvertebrates, as these living beings are BIOINDICATORS of water quality according to their sensitivity level. This level is on a scale of 1 to 10, corresponding 1 to the strongest individuals and 10 to the most sensitive. The findings were verified with physicochemical water measurements (pH, transparency and temperature) using GLOBE protocols.

To determine the sensitivity levels of each group of macroinvertebrates the MMAYA guide (2012) was used.

### **5. RESULTS**

#### 5.1 Data Analysis

Each of these data was uploaded to the database of GLOBE website, enriching the registration of similar activities undertaken the previous year. In addition, it is planned to carry out the same sampling next year and thus compare whether there were improvements in water quality or not.

THE GLOBE PROGRAM Entr	ada de datos CIENCIA			Bienvenidos Darío Greni
datos Inicio / Escuela No. 88 Alfredo B.	Nobel / Cascadita de Los Monj	es / Freshwater Macroinvertebrates		
Taxón 1				🗙 Eliminar
Clasificación taxonómica *	Taxón *	Nombre común	Número total *	¿Realizó una
Family	<ul> <li>Talitridae</li> </ul>	*	4	submuestra?
				□ Si ® No
Taxón 2				🗙 Eliminar
Clasificación taxonómica *	Taxón *	Nombre común	Número total *	¿Realizó una
Family	• Lumbriculidae	*	3	submuestra?
				© Sí ● No
Taxón 3				🗶 Eliminar
Clasificación taxonómica *	Taxón *	Nombre común	Número total *	¿Realizó una
Family	• Planorbidae	¥	2	submuestra?
				◎ Sí ® No
Taxón 4				🗙 Eliminar
Clasificación taxonómica *	Taxón *	Nombre común	Número total *	¿Realizó una
Family		•	5	submuestra?

Data registered on GLOBE web site

Once the specimens were sorted and counted, proceeded to record data in tables and graphs were developed to capture results in a more illustrative way.

### **5.2 Description of the sampling areas**

Observations of the physical environment were very different:

### • ARTIGAS PARK:

- A site with lots of vegetation: in the creek shores there were grasses.
- Large accumulation of household waste: plastic bags, plastic and glass bottles, paper, fabrics.
- On the water surface observed an oily layer.
- It is an area that is not affected by agricultural activities.

### • PACIFICO CREEK:

- The site had lots of mud, was slippery and there was much vegetation on both shores.
- That mud was greasy, thick and black with smell of sewage.
- There was waste, but less than in the previous site.
- On the water surface observed an oily layer.
- It is an area used for cattle ranching.

#### • CASCADITA DE LOS MONJES:

- Of the three sites is the one with more vegetation and less human intervention.
- Large presence of grass on both shores was observed.
- It is a field used only for cattle ranching.
- Water had no odor.
- There were birds in the area.
- We saw no waste in our sampling area.

### Table 1A

Elements used for habitat characterization of the sampling areas.

ELEMENTS TO OBSERVE	ARTIGAS	PACIFICO	CASCADITA DE LOS MONJES
Presence of cattle	NO	ххх	ххх
Presence of birds	хх	ххх	ХХХ
Water with smell	х	ххх	NO
Neighboring crops	NO	хх	NO
Algae	NO	NO	NO
Turbulence	NO	NO	NO
Riparian forest	NO	ххх	ХХХ
Stream bed	muddy	muddy	muddy
Stream width	4 meters	8 meters	4 meters

### Source: Own Processing

\* Note: the X letters represent the degree of occurrence of the observed, where X corresponds to "poor" and three X stands for "overmuch"

### 5.3 Physicochemical water quality

### Table 2

ARTIGAS PARK	PACIFICO CREEK	CASCADITA DE LOS MONJES		
Transparency				
Measurement 1: 91 cm	Measurement 1: 48 cm	Measurement 1: 87 cm		
Measurement 2: 90 cm	Measurement 2: 50 cm	Measurement 2: 85.8 cm		
Measurement 3: 91 cm	Measurement 3: 49 cm	Measurement 3: 86 cm		
	рН			
Measurement 1: 9.7	Measurement 1: 8.4	Measurement 1: 8.7		
Measurement 2: 9.7	Measurement 2: 8.2	Measurement 2: 8.5		
Measurement 3: 9.5	Measurement 3: 8.2	Measurement 3: 8.6		
Temperature				
Measurement 1: 25 ° C	Measurement 1: 22 ° C	Measurement 1: 17 ° C		
Measurement 2: 24 ° C	Measurement 2: 22.5 ° C	Measurement 2: 19 ° C		
Measurement 3: 25 ° C	Measurement 3: 22 ° C	Measurement 3: 18 ° C		

### **5.4 Analysis of results**

Number of individuals per species of macroinvertebrates found in the sampling areas.

Table 3

### April 2018

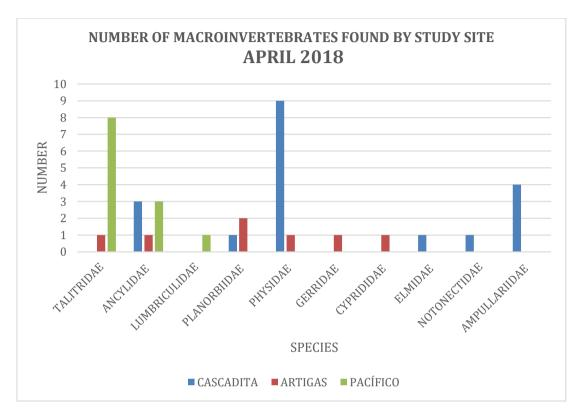
SPECIES	CASCADITA DE LOS MONJES	ARTIGAS PARK	PACÍFICO CREEK	INDEX BMWP
TALITRIDAE		1	8	4
ANCYLIDAE	3	1	3	6
LUMBRICULIDAE			1	1
PLANORBIIDAE	1	2		4
PHYSIDAE	9	1		4
GERRIDAE		1		5
CYPRIDIDAE		1		4
ELMIDAE	1			4
NOTONECTIDAE	1			6
AMPULLARIIDAE	4			5
ABUNDANCE	19	7	12	
NUMBER OF FAMILIES	6	6	3	

### Table 4

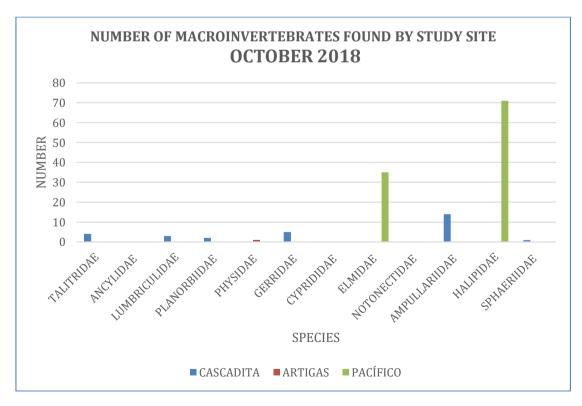
October 2018

SPECIES	CASCADITA DE LOS MONJES	PARQUE ARTIGAS	ARROYO PACÍFICO	INDEX BMWP
TALITRIDAE	4	ARTIGAS	TACIFICO	4
ANCYLIDAE				
LUMBRICULIDAE	3			1
PLANORBIIDAE	2			4
PHYSIDAE		1		4
GERRIDAE	5			5
CYPRIDIDAE				
ELMIDAE			35	4
NOTONECTIDAE				
AMPULLARIIDAE	14			5
HALIPIDAE			71	4
SPHAERIIDAE	1			4
ABUNDANCE	29	1	106	
NUMBER OF FAMILIES	6	1	2	









Relations were established between the physicochemical values of the areas studied with macroinvertebrates according sensitivity indices.

Based on these data, we can affirm:

	1ST SAMPLING	2nd SAMPLING
Beings	19	29
Families	6	6
	The family with the greatest number of beings was PHYSIDAE with a total of 9.	The family with the greatest number of beings was AMPULLARIDAE with a total of 14.
	The second family with the most selected beings was AMPULLARIDAE (4).	The second family with the most beings collected was GERRIDAE (5).
	The families with only one being	The family with only one being was SPHAERIIDAE
	were ELMIDAE, PLANORBIDAE, NOTONECTIDAE.	SPHAEKIIDAE
	The highest biotic index is 6 (2 families) and the lowest is 4 (3 families).	The highest biotic index is 5 (2 families) and the lowest is 1 (1 family).
	The total corresponding to the biotic index is 29.	The total corresponding to the biotic index is 23.
	According to the BMWP biotic index, water quality is CRITICAL.	According to the BMWP biotic index, water quality is CRITICAL.

### Cascadita de los Monjes

### Artigas Park

	1ST SAMPLING	2nd SAMPLING
Beings	7	1
Families	6	1
	The family with the largest number	The only family found was the
	of beings was PLANORBIDAE	PHYSIDAE
	with a total of 2.	
	The rest of the families only have	
	one being.	
	The highest biotic index is 6 (1	The only biotic index is 4.
	families) and the lowest is 4 (4	
	families).	
	The total corresponding to the	The total corresponding to the
	biotic index is 27.	biotic index is 4.
	According to the BMWP biotic	According to the BMWP biotic
	index, water quality is CRITICAL.	index, water quality is VERY
		CRITICAL.

### Arroyo Pacífico

	1ST SAMPLING	2nd SAMPLING
Beings	12	106
Families	3	2
	The family with the greatest	The family with the largest number
	number of beings was	of beings was HALIPIDAE with a
	TALITRIDAE with a total of 2.	total of 71.
	There are 3 beings of the	There are 35 beings of the
	ANCYLIDAE family and a	ELMIDAE family.
	member of the LUMBRICULI-	
	DAE family.	
	The highest biotic index is 6 (1	The only biotic index is 4.
	family) and the lowest is 1 (1	
	family).	
	The total corresponding to the	The total corresponding to the
	biotic index is 11.	biotic index is 8.
	According to the BMWP biotic	According to the BMWP biotic
	index, water quality is CRITICAL.	index, water quality is VERY
		CRITICAL.



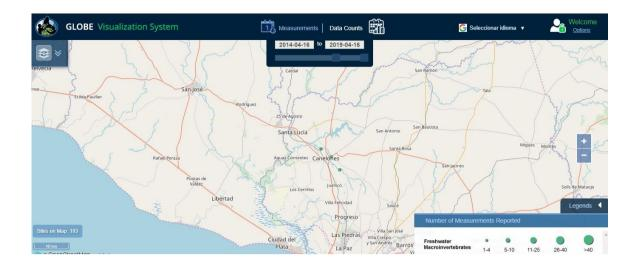


Figure 1: Data on GLOBE visualization system

#### 6. DISCUSSION

The three sampling sites differ from each other as the Cascadita de los Monjes is the one with less human intervention because it is only surrounded by fields of cattle breeding, however the Artigas Park site is the most modified for being in the outskirts of Canelones city. Finally, the Pacífico creek site presents modifications due to crops since one of its banks has plantations of genetically modified soybeans, with all that this entails: use of pesticides, herbicides and fertilizers. (Difilippo, s.d.)

But the latter is the one with the highest level of water quality according to the types and amounts of macroinvertebrates found. In addition, many individuals and variety of species were observed.

After attending the University of Sciences (UDELAR), it was understood that for a stream having living beings in it, the pH should be between 4.5 and 9.5. A good quality water must have a pH between 6 and 9. It should be noted that this varies if there is vegetation in the sampling sites. Thus, it was established that the samples were drawn from similar sites (muddy bottom type), still water, muddy banks, banks with vegetation).

According this first survey we can conclude that the quality of this water body, so important for the inhabitants of the area, could present a slightly different level of impairment in the three study sites.

Throughout this process, we performed all the sampling work, analysis and data upload. The relationship between us was improved thanks to the team work carried out. The importance of having a stream of water as much suitable as possible for consumption and use was understood, as well as the fact of raising public awareness about this issue.

### 7. CONCLUSIONS

### CASCADITA DE LOS MONJES

While the same number of families was found and the number of beings increased, the biotic index is lower in the 2nd sampling.

This could be due to:

Influence of human activities: there was a clearing of trees greater than at the beginning of the year.

Maybe the water conditions have changed making the macroinvertebrates look for a new site with better conditions to live.

Upstream, there may have been some change in water quality.

The decrease in the channel limits the number of families found.

The channel was modified due to the fall of trees as the discarded remains accumulated in the stream.

#### ARTIGAS PARK

In the second sampling, fewer beings and fewer families were found, therefore, the biotic index decreased, from critical to very critical.

It may be due to:

There is a modification of the habitat of the macroinvertebrates since the human cut the water flow in order to avoid flooding in that area of the city of Canelones.

The conditions are not given for the macroinvertebrates to live there.

The effluents that reach this current stagnate generating unfavorable conditions for the development of life.

#### PACÍFICO CREEK

Although more beings were found in the second sampling period, the number of families decreased as the biotic index did.

That may be due to:

The found beings are more resistant to the changes and the conditions of the place made possible the reproduction of these two families in particular.

The oily layer present in the month of April was not observed.

Being an area where there are soy plantations, the chemicals used in this crop can reach the water flow, altering the conditions that make life possible. The waters were more stagnant.

Therefore, it may be necessary further research studying macroinvertebrates in one study site at different depths and distances from the banks and research on the relationship of the clams with the medium, nutrients, competitors and conditions that promote or affect their growth. To improve research, it could be proposed in a future stage to collect samples at all sites at the same time, in a period of less than a week and similar atmospheric conditions.

Based on the study and after analyzing the results, we cannot risk saying that there is contamination in the watercourse studied since it would be necessary to investigate other parameters in Canelón Chico water course to complement this research.

### BIBLIOGRAPHY

Achkar, M. (2012). Cuenca del Río Santa Lucía - Uruguay Aportes para la discusión ciudadana. Recuperado de <u>https://www.redes.org.uy/wp-</u> content/uploads/2012/12/Publicacion-Santa-Lucia-WEB.pdf

Arango, N. et al. (2009). Principios y prácticas de la enseñanza de la ecología en el patio de la escuela. Instituto de Ecología y Biodiversidad – Fundación Senda Darwin. Santiago, Chile.

Di Filippo, Aldo. Impactos del Cultivo de Soja en Uruguay. (s.d)

MACHIN, Emanuel. Miniguía zooplancton y macroinvertebrados de agua dulce de Uruguay (s.d.)

Resolución Ministerial N° 229. Diario Oficial de la República Oriental del Uruguay, Montevideo, Uruguay. 23 de noviembre de 2015.

Reichert Lang, Juan Jorge. Atlas ilustrado de los peces de agua dulce del Uruguay. Rocha: PROBIDES, UNDP. 2002.

### Web sites

Enseñanza de la ecología en el patio de la escuela. 2014. [ONLINE] (CITADO MARZO 2016]. Disponible en Internet en: <u>http://eepechile.blogspot.com.uy/p/ciclo-de-indagacion.html</u>

Guía del docente GLOBE: https://www.globe.gov/es/do-globe/globe-teachers-guide

Morelli, Enrique, Verdi, Ana, Diversidad de macroinvertebrados acuáticos en cursos de agua dulce con vegetación ribereña nativa de Uruguay. Revista Mexicana de Biodiversidad [en línea] 2014, 85 [Fecha de consulta: 5 de febrero de 2018] Disponible en:<http://www.redalyc.org/articulo.oa?id=42532670017> ISSN 1870-3453

Observando nuestro entorno local: exploraciones escolares. Pág. 191-204 (PDF download available). Available from:

https://www.researchgate.net/publication/317045991\_Observando\_Nuestro\_Entorno\_Lo cal\_Exploraciones\_Escolares\_Pag\_191-204 [accessed Feb 05 2018]. Unidad de Gestión Ambiental y Calidad del Agua – VRHR y del ULRA de la UMSS. 2012. Guía para evaluar la calidad acuática mediante el índice BMWP/Bol. La Paz.

PACHECO, Juan Pablo et al. Evaluación del estado trófico de arroyos de la cuenca de Paso Severino (Florida, Uruguay) mediante la utilización del índice biótico TSI-BI. AUGMDOMUS, [S.l.], v. 4, p. 80-91, jan. 2013. ISSN 1852-2181. Disponible en: <a href="https://revistas.unlp.edu.ar/domus/article/view/502">https://revistas.unlp.edu.ar/domus/article/view/502</a>>. Fecha de acceso: 06 feb. 2018

Programa GLOBE Argentina. 2013. [ONLINE] [Citado abril 2016]. Disponible en Internet en: <u>www.globeargentina.org/</u>

### ACKNOWLEDGMENTS

To begin with, we thank María José Manivesa who has joined this project in 2017, a Chemistry Engineer who guided our work and enabled its registration in a more methodical way.

To Andrea Ventoso (National Coordinator of the GLOBE Program in Uruguay) with who we have worked since 2012 conducting workshops and field trips with students. Her contribution has enriched this research significantly.

To the Limnologist Rafael Arocena, from the University of Sciences (UDELAR) with who everything related to pH and bioindicators was worked.

To the teacher, Headmistress and Hydrosphere Master Trainer, Patricia Píriz, who was invited to the school to give a talk before the start of the investigation, to learn a little more about macroinvertebrates.

To the Biologist Claudia Caro Vera, from Perú, for bearings in the preparation of the report and review of literature providing interesting results.

### Annex 1:

### Schedule of Activities

DATE	ACTIVITY
18/04/2018	Field trip: collecting macroinvertebrates in ARROYO PACÍFICO
19/04/2018	Field trip: collecting macroinvertebrates in PARQUE ARTIGAS
20/04/2018	Field trip: collecting macroinvertebrates in CASCADITA DE LOS MONJES
25/04/2018	COUNTING AND CLASSIFYING
	ELEMENTS: specimens, key, sensitivity level book, alcohol, trays, bowl, colander
	Index Biological Monitoring Working Party (BMWP) was instituted in England in 1970, as a simple method that assigns a score to all groups identified macroinvertebrate to the family level, having qualitative data of presence as a requirement or absence. Assigned score goes from 1 to 10 according to the tolerance to pollution. The most sensitive families have a score of 10 and the least sensitive of 1. Alba-Tercedor & Sánchez Ortega 198821 performed the adaptation of this index and called it BMWP'. (MMAYA, 2012, p. 20)
11/05/2018	We coordinate a visit to the University of Sciences to work as follows: Bio-indicators, PH.
	THIS ACTIVITY WAS CONDUCTED BY PROFESSOR AROCENA
	We attended the 5th of June at 11:00
13/07/2018	We began to organize information about macroinvertebrates.
19/07/2018	We work with the recognition and information search of each of the macroinvertebrates. We draw each of them.
01/08/2018	We finished creating the information sheets for each of the species found.
03/08/2018	We prepare our exhibition for the Congress of Science Clubs.
07/08/2018	We attended the Congress of Science Clubs.
14/08/2018	We began to organize our research report.

18/10/2018	Field trip: collecting macroinvertebrates in ARROYO PACÍFICO
19/10/2018	Field trip: collecting macroinvertebrates in PARQUE ARTIGAS
20/10/2018	Field trip: collecting macroinvertebrates in CASCADITA DE LOS MONJES
31/10/2018	We perform the classification and counting of each of the macroinvertebrates found.
01/11/2018	We begin to write our conclusions.
05/11/2018	We finalize our research report.
08-10/11/18	We participate in the National Science Clubs Fair.

### Annex 2

THE GLOBE PROGRAM Entrada				
atos Inicio / Escuela No. 88 Alfredo B. Not	el / Cascadita de Los Monje	es / Freshwater Macroinvertebrates		
Taxón 1				🗙 Eliminar
Clasificación taxonómica *	Taxón *	Nombre común	Número total *	¿Realizó una
Family		r Nomble comun	4	submuestra?
( during	rentinge			Si 🖲 No
Taxón 2				🗶 Eliminar
Clasificación taxonómica *	Taxón *	Nombre común	Número total *	¿Realizó una
Family			3	submuestra?
				◎ Sí ® No
Taxón 3				🗙 Eliminar
Clasificación taxonómica *	Taxón *	Nombre común	Número total *	¿Realizó una
Family	Planorbidae		2	submuestra?
				O Si 🖲 No
Taxón 4				🗙 Eliminar
Clasificación taxonómica *	Taxón *	Nombre común	Número total *	¿Realizó una
Family	Gerridae		5	submuestra?
A second se				◎ Si ● No
Taxón 5				🗙 Eliminar
https://data.globe.gov/#/submissions	/18404665/edit?site_id=1006	31&protocol_set_id=302&orgid=2036	09	\$
▶ Accorhotels.com				sted b 🗋 VIP Club – Premium
		•		
THE GLOBE PROGRAM Entrada	a de datos CIENCIA			Bienvenidos Darío Gren
atos Inicio / Escuela No. 88 Alfredo B. Not	el / Arroyo Pacífico / Fresh	water Macroinvertebrates		
Presentación creado con éxito.Impri	imir esta presentación or Cre			×
Freshwater Mac	roinvertebr	ates Editing		0
Measured on date	roinvertebr	rates Editing		
Measured on date	roinvertebr	rates Editing	* indica	Secciones o campos obligatorios
Measured on date 2018-10-18	roinvertebr	rates Editing	* indica	
Measured on date 2018-10-18  Control C	roinvertebr	ates Editing	* indica	
Measured on date 2018-10-18	roinvertebr	rates Editing	* indica	
Measured on date 2018-10-18  Control C		rates Editing	* indica	
Measured on date 2018-10-18  Filja los tipos de hábitat Todos los hábitats Combinados o	05		* indica	
Measured on date 2018-10-18  Filja los tipos de hábitat Todos los hábitats Combinados  Rápidos Corre Pozas/chard	05		* indica:	
Measured on date 2018-10-18 Elija los tipos de hábitat Todos los hábitats Combinados o Rápidos Corre Pozas/charc Vegetación sumergida orillas cor Temporadas *	05		* indica	
Measured on date 2018-10-18 Elija los tipos de hábitat Todos los hábitats Combinados Rápidos Corre Pozas/charc Vegetación sumergida onlias con	05		* indica	
Measured on date 2018-10-18 Elija los tipos de hábitat Todos los hábitats Combinados • Rápidos © Corre © Pozas/chard Vegetación sumergida © orillas con Temporadas * Spring •	ros n vegetación I III Fondo lodo		* indica:	secciones o campos obligatorios
Measured on date 2018-10-18 Elija los tipos de hábitat Todos los hábitats Combinados Rápidos Corre Pozas/charc Vegetación sumergida Onilias cor Temporadas * Spring THE GLOBE PROGRAM Entrade	ros n vegetación ⊠ Fondo Iodo a <b>de datos CIENCIA</b>	oso 🔲 Grava o arena	* indica:	
Measured on date 2018-10-18 Elija los tipos de hábitat Todos los hábitats Combinados Rápidos Corre Pozas/charc Vegetación sumergida orillas con Temporadas * Spring THE GLOBE PROCRAM Entrada atos Inicio / Escuela No. 88 Alfredo B. Not	os n vegetación III Fondo lodo <b>a de datos C/ENC/A</b> bel / Parque Artigas / Fresh	oso 🔲 Grava o arena	* indica:	secciones o campos obligatorios
Measured on date 2018-10-18 Elija los tipos de hábitat Todos los hábitats Combinados Rápidos Corre Pozas/charc Vegetación sumergida orillas con Temporadas * Spring • THE CLOBE PROCRAM Entrada atos Inicio / Escuela No. 88 Alfredo B. Not Rápidos © Corre Pozas/charc	os n vegetación III Fondo Iodo <b>a de datos CIENCIA</b> bel / Parque Artigas / Fresh os	so Grava o arena water Macroinvertebrates	* indica	secciones o campos obligatorios
Measured on date 2018-10-18 Elija los tipos de hábitat Todos los hábitats Combinados Rápidos Corre Pozas/charc Vegetación sumergida orillas con Temporadas * Spring • THE CLOBE PROCRAM Entrada atos Inicio / Escuela No. 88 Alfredo B. Not Rápidos © Corre Pozas/charc Vegetación sumergida orillas con	os n vegetación III Fondo Iodo <b>a de datos CIENCIA</b> bel / Parque Artigas / Fresh os	so Grava o arena water Macroinvertebrates	* indica	secciones o campos obligatorios
Measured on date 2018-10-18 Elija los tipos de hábitat Todos los hábitats Combinados Rápidos Corre Pozas/charc Vegetación sumergida orillas con Temporadas * Spring • THE CLOBE PROCRAM Entrada atos Inicio / Escuela No. 88 Alfredo B. Not Rápidos © Corre Pozas/charc	os n vegetación III Fondo Iodo <b>a de datos CIENCIA</b> bel / Parque Artigas / Fresh os	so Grava o arena water Macroinvertebrates	* indica	secciones o campos obligatorios
Measured on date 2018-10-18 Elija los tipos de hábitat Todos los hábitats Combinados Rápidos Corre Pozas/charc Vegetación sumergida orillas con Temporadas THE CLOBE PROCRAM Entrada atos Inicio / Escuela No. 88 Alfredo B. Not Rápidos Corre Pozas/charc Vegetación sumergida orillas con	os n vegetación III Fondo Iodo <b>a de datos CIENCIA</b> bel / Parque Artigas / Fresh os	so Grava o arena water Macroinvertebrates	* Indica	secciones o campos obligatorios
Measured on date 2018-10-18 Elija los tipos de hábitat Todos los hábitats Combinados Rápidos Corre Pozas/charc Vegetación sumergida orillas con Temporadas * Spring • THE CLOBE PROCRAM Entradé atos Inicio / Escuela No. 88 Alfredo B. Not Rápidos Corre Pozas/charc Vegetación sumergida orillas con Temporadas *	os n vegetación III Fondo Iodo <b>a de datos CIENCIA</b> bel / Parque Artigas / Fresh os	so Grava o arena water Macroinvertebrates	* indica	secciones o campos obligatorios
Measured on date 2018-10-18 Elija los tipos de hábitat Todos los hábitats Combinados Rápidos Corre Pozas/charc Vegetación sumergida onilias con Temporadas THE CLOBE PROCRAM Entradé atos Inicio / Escuela No. 88 Alfredo B. Not Rápidos Corre Pozas/charc Vegetación sumergida onilias con Temporadas *	os n vegetación III Fondo Iodo <b>a de datos CIENCIA</b> bel / Parque Artigas / Fresh os	so Grava o arena water Macroinvertebrates	* indica:	secciones o campos obligatorios
Measured on date 2018-10-18 Elija los tipos de hábitat Todos los hábitats Combinados Rápidos Corre Pozas/charc Vegetación sumergida onlias cor Temporadas * Spring THE CLOBE PROCRAM Entrade atos Inicio / Escuela No. 88 Alfredo B. Not Rápidos Corre Pozas/charc Vegetación sumergida onlias cor Temporadas * Spring	os n vegetación <sup>III</sup> Fondo lodo <b>a de datos C/ENC/A</b> tel <b>/ Parque Artigas</b> / Fresh tos n vegetación III Fondo lodo	so Grava o arena water Macroinvertebrates	* indica:	secciones o campos obligatorios
Measured on date 2018-10-18 Elija los tipos de hábitat Todos los hábitats Combinados Rápidos Corre Pozas/charc Vegetación sumergida Ortilas cor Temporadas THE CLOBE PROCRAM Entrada atos Inicio Escuela No. 88 Alfredo B. Not Rápidos Corre Pozas/charc Vegetación sumergida Ortilas cor Temporadas Spring Taxa recopilada por Fondo lodo	os n vegetación  ☑ Fondo lodo e de datos C/ENCIA tel / Parque Artigas / Fresh os n vegetación  ☑ Fondo lodo	so Grava o arena water Macroinvertebrates	* indica:	secciones o campos obligatorios
Measured on date 2018-10-18 Elija los tipos de hábitat Todos los hábitats Combinados Rápidos Corre Pozas/charc Vegetación sumergida Ortilas cor Temporadas THE CLOBE PROCRAM Entrade atos ínicio / Escuela No. 88 Alfredo B. Not Rápidos Corre Pozas/charc Vegetación sumergida Ortilas cor Temporadas Spring Taxa recopilada por Fondo lodod Número de muestras Estimació	os n vegetación <sup>III</sup> Fondo lodo <b>a de datos C/ENC/A</b> tel <b>/ Parque Artigas</b> / Fresh tos n vegetación III Fondo lodo	so Grava o arena water Macroinvertebrates	* Indica:	secciones o campos obligatorios
Measured on date 2018-10-18 EIIja los tipos de hábitat Todos los hábitats Combinados Rápidos © Corre Pozas/charce Vegetación sumergida © orillas cor Temporadas THE CLOBE PROCRAM Entradé atos Inicio / Escuela No. 88 Affredo B. Not Rápidos © Corre Pozas/charce Vegetación sumergida © orillas cor Temporadas Spring THE CLOBE PROCRAM Entradé Taxa recopilada por Fondo lodoc Número de muestras Estimación T	tos n vegetación <sup>I</sup> Fondo lodo a de datos CIENCIA nel / Parque Artigas / Fresh tos n vegetación <sup>I</sup> Fondo lodo PSO n del Porcentaje de Área del	so Grava o arena water Macroinvertebrates	* indica	secciones o campos obligatorios
Measured on date 2018-10-18 Elija los tipos de hábitat Todos los hábitats Combinados Rápidos Corre Pozas/charc Vegetación sumergida Ontilas cor Temporadas * Spring • THE GLOBE PROCRAM Entrade atos Inicio / Escuela No. 88 Affredo B. Not Rápidos © Corre Pozas/charc Vegetación sumergida Ontilas cor Temporadas * Spring • Taxa recopilada por Fondo locio Número de muestras * Estimació	os n vegetación  ☑ Fondo lodo e de datos C/ENCIA tel / Parque Artigas / Fresh os n vegetación  ☑ Fondo lodo	so Grava o arena water Macroinvertebrates	* indica	secciones o campos obligatorios
Measured on date 2018-10-18 EIIja los tipos de hábitat Todos los hábitats Combinados Rápidos © Corre Pozas/charce Vegetación sumergida © orillas cor Temporadas THE CLOBE PROCRAM Entradé atos Inicio / Escuela No. 88 Affredo B. Not Rápidos © Corre Pozas/charce Vegetación sumergida © orillas cor Temporadas Spring THE CLOBE PROCRAM Entradé Temporadas Spring Taxa recopilada por Fondo lodoc Número de muestras Estimación T	tos n vegetación <sup>I</sup> Fondo lodo a de datos CIENCIA nel / Parque Artigas / Fresh tos n vegetación <sup>I</sup> Fondo lodo PSO n del Porcentaje de Área del	so Grava o arena water Macroinvertebrates	* indica :	secciones o campos obligatorios
Measured on date 2018-10-18 EIIja los tipos de hábitat Todos los hábitats Combinados Rápidos © Corre Pozas/charce Vegetación sumergida © orillas cor Temporadas THE CLOBE PROCRAM Entradé atos Inicio / Escuela No. 88 Affredo B. Not Rápidos © Corre Pozas/charce Vegetación sumergida © orillas cor Temporadas Spring THE CLOBE PROCRAM Entradé Taxa recopilada por Fondo lodoc Número de muestras Estimación T	tos n vegetación <sup>I</sup> Fondo lodo a de datos CIENCIA nel / Parque Artigas / Fresh tos n vegetación <sup>I</sup> Fondo lodo PSO n del Porcentaje de Área del	so Grava o arena water Macroinvertebrates	* indica :	secciones o campos obligatorios
Measured on date 2018-10-18  Elija los tipos de hábitat Todos los hábitats Combinados  Rápidos Corre Pozas/charc Vegetación sumergida Ortilas cor Temporadas THE CLOBE PROCRAM Entrade atos Inicio Escuela No. 88 Alfredo B. Not Rápidos Corre Pozas/charc Vegetación sumergida Ortilas cor Temporadas  Spring Taxa recopilada por Fondo locido Número de muestras Estimació T 10	os n vegetación  ☑ Fondo lodo a <b>de datos C/ENCIA</b> el / Parque Artigas / Fresh os n vegetación  ☑ Fondo lodo pso n del Porcentaje de Área del %	so Grava o arena water Macroinvertebrates	* indica:	secciones o campos obligatorios

### Data entry screenshots to the GLOBE database

### Annex 3

#### Badges to which the group nominates

### **COLLABORATION**

To carry out this research has been a great collaborative work between different social actors with a level of expertise that made it possible to reach the expected results. In addition to collaboration on various teams inside and outside of the classroom, this work is also supported with a biologist, a chemical engineer and with members of the departmental community with who it will seek to further improve the quality of the water of this stream of study and enjoy the same as it was previously the case. In this 2019 will be added the historical Institute of Canelones, providing a look from the importance of this stream at historic level.

### **COMMUNITY IMPACT**

After starting work on this project in class, there has been a profound change in the student body regarding environment care already awareness on the importance of this current water. This process of awareness has been communicated to their families not only in a fair that was held in our school in December 2018, but also through the local press. It is planned to make a citizen intervention in order to inform Canelones citizens in a more direct way and add the work carried out by Canelones' municipality. In addition, in December 2018, this research was presented to the National Science Clubs Fair.

### CONNECTION TO A STEM PROFESSIONAL

Due to the complexity of knowledge which should be handled in this investigation, it was necessary to work with a biologist (Emanuel Machin) since its beginning. It was he who supported work on computer, the field trips and the handling of information obtained after the performed survey. This biologist is promoting the creation of a protected Area in part of the area in which pass this stream. We also worked with a chemical engineer (María José Manivesa) everything relevant to the characteristics of the water stream itself as well as writing a scientific report. She boosted the analysis of information and obtaining conclusions, encouraging critical reflection of the data.

### Annex 4

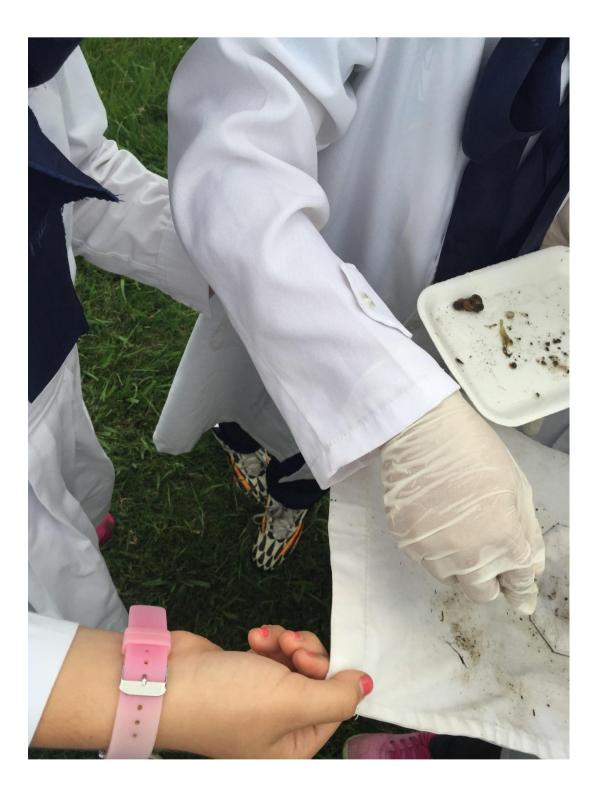
### Photographs



Cascadita de los Monjes



Artigas Park





Artigas Park



Pacific Creek